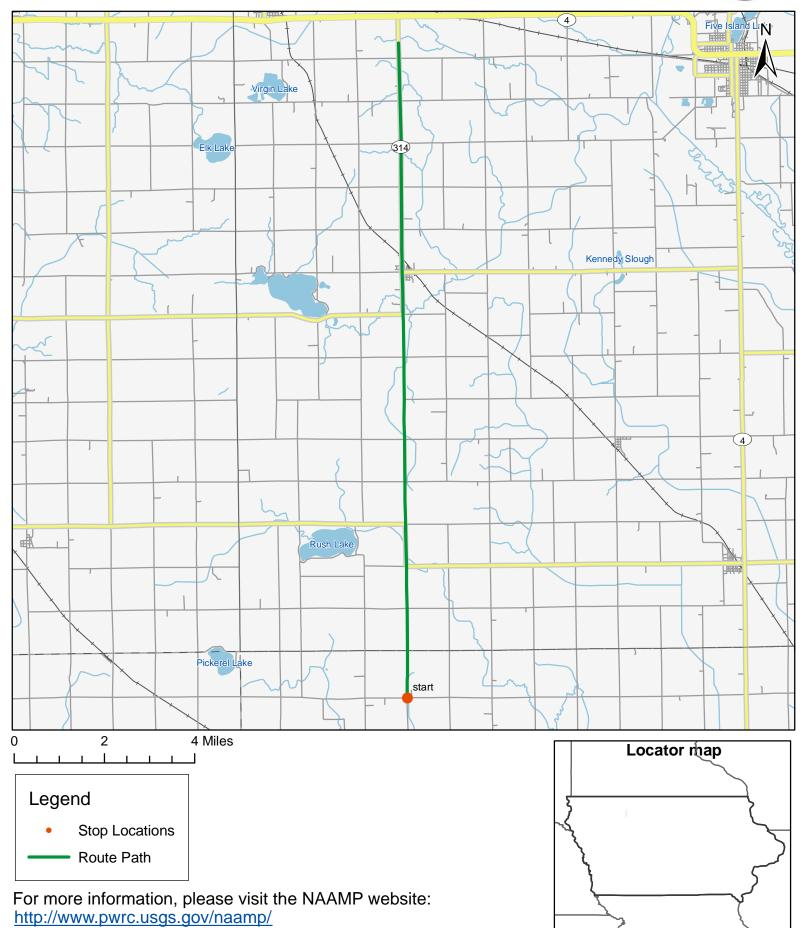
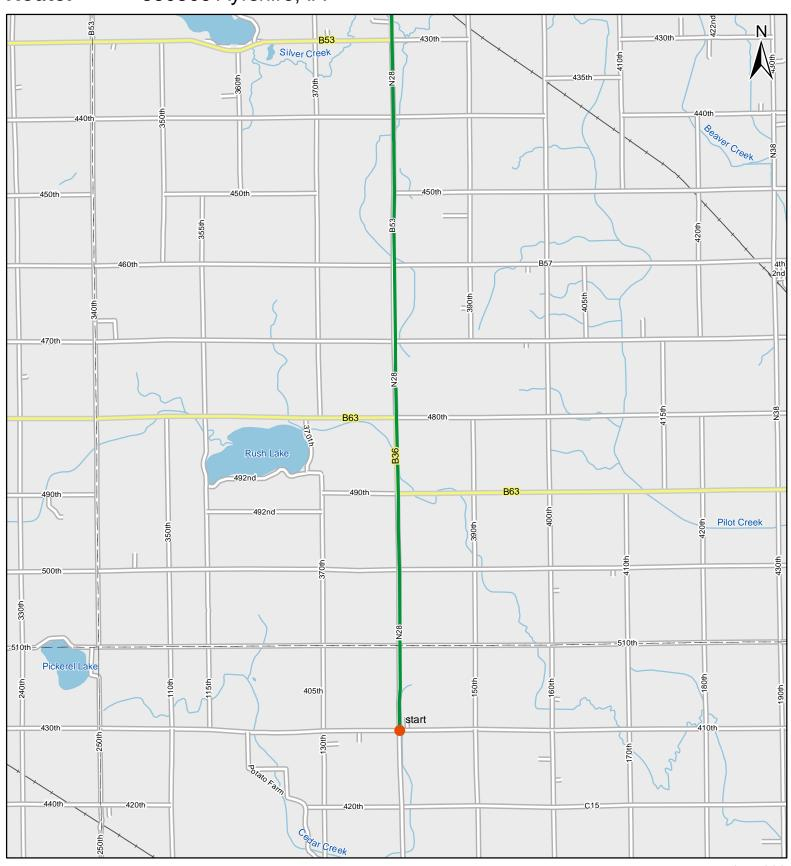
## North American Amphibian Monitoring Program

Route: 360509 Ayrshire, IA





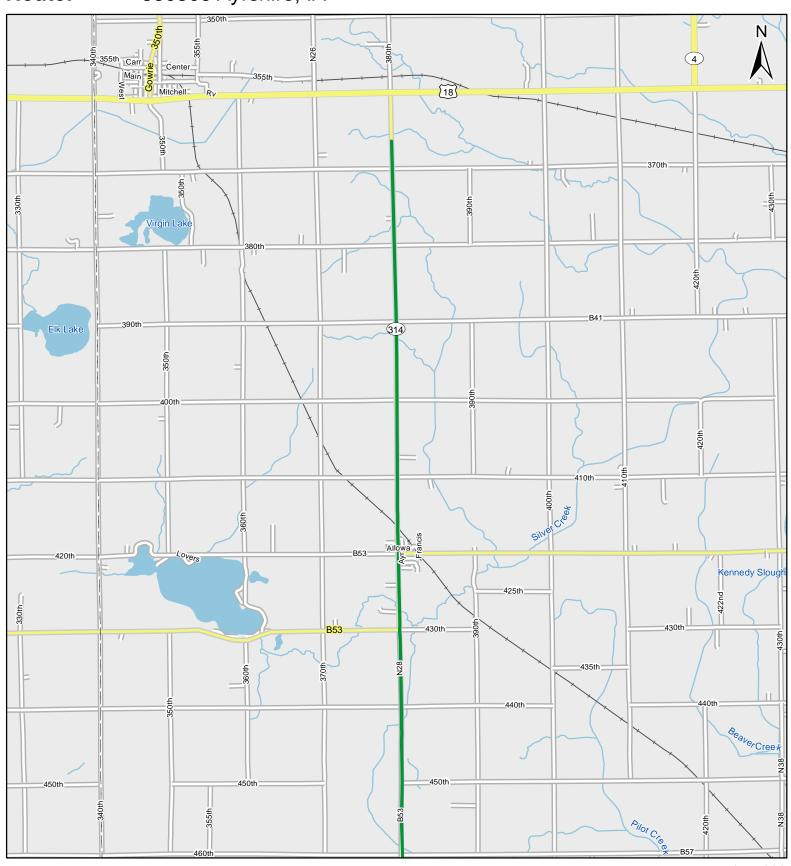
Route: 360509 Ayrshire, IA



0 1 Miles 1:75,000



Route: 360509 Ayrshire, IA



0 1 Miles

1:75,000



Stop Locations

Route Path



## Frog and Toad Call Survey Route Description

Route ID 360509

Established:	
--------------	--

Site Number	Name	County	Latitude	Longitude	Directions	
1		Pocahontas	42.8992004	-94.8364029	North of 410th, creek on right side of N28.	
2	1.5	Palo Alto	42.9164009	-94.8361969	Ephemeral pond on right side of N28, 2/10	
					mi south of 500th.	
3	1.2	Palo Alto	42.9352989	-94.8363037	Ephemeral pond on right side of road, next	
					to small pull-off.	
4	0.8	Palo Alto	42.9488983	-94.8363037	Intersection of creek and N28 just north of	
					B63	
5	1.6	Palo Alto	42.9700012	-94.8364029	Creek to right of road just north of 470th.	
6	1	Palo Alto	42.9838982	-94.8364029	150 feet north of 460th, creek of right of	
					road	
7	1.7	Palo Alto	43.013401	-94.8360977	Creek intersects N28 near farm.	
8	8 1.4	Palo Alto	43.0326996	-94.8363037	Creek intersects N28 2/10 mile north	
					420th.	
9	3.2	Palo Alto	43.0802002	-94.8360977	Small wooded area to the right of road with	
		<u> </u>			pond.	
10	2.6	Palo Alto	43.1127014	-94.8365021	Small creek intersects N28, ephemeral	
					ponds on both sides of road.	